

Location of the Development 發展項目的位置


Extract from the aerial photograph taken by the Survey and Mapping Office of the Lands Department at a flying height of 6,900 feet, photo No.E199469C, dated 6th March 2023.

摘錄自地政總署測繪處於2023年3月6日在6,900呎飛行高度拍攝之鳥瞰照 片,編號為E199469C。

Notes :

- 1. The Aerial Photograph is provided by the CSDI Portal and intellectual property rights are owned by the Government of the HKSAR.
- 2. Survey and Mapping Office, Lands Department, The Government of HKSAR © copyright reserved reproduction by permission only.
- 3. The Vendor advises prospective purchasers to conduct an on-site visit for a better understanding of the Development site, its surrounding environment and the public facilities nearby.
- 4. The aerial photograph may show more than the area required under the Residential Properties (First-hand Sales) Ordinance due to the technical reason that the boundary of the Development is irregular.

| 附註: | |
|--|--|
| 鳥瞰照片由空間數據共享平台提供,香港特別行政區政府為知識產權擁 有人。 | |
| 2. 香港特別行政區地政總署測繪處©版權所有,未經許可,不得複製。 | |
| 賣方建議買方到該發展地盤作實地考察,以獲取對該發展地盤以及周圍 地區的公共設施及環境較佳的了解。 | |
| 由於發展項目的邊界不規則的技術原因,鳥瞰照片可能顯示多於《一手 住宅物業銷售條例》所要求顯示的範圍。 | |



Location of the Development 發展項目的位置

Extract from the aerial photograph taken by the Survey and Mapping Office of the Lands Department at a flying height of 6,900 feet, photo No.E199470C, dated 6th March 2023.


摘錄自地政總署測繪處於2023年3月6日在6,900呎飛行高度拍攝之鳥瞰照 片,編號為E199470C。

Notes :

- 1. The Aerial Photograph is provided by the CSDI Portal and intellectual property rights are owned by the Government of the HKSAR.
- 2. Survey and Mapping Office, Lands Department, The Government of HKSAR © copyright reserved reproduction by permission only.
- 3. The Vendor advises prospective purchasers to conduct an on-site visit for a better understanding of the Development site, its surrounding environment and the public facilities nearby.
- 4. The aerial photograph may show more than the area required under the Residential Properties (First-hand Sales) Ordinance due to the technical reason that the boundary of the Development is irregular.

附註:

- 鳥瞰照片由空間數據共享平台提供,香港特別行政區政府為知識產權擁 有人。
- 2. 香港特別行政區地政總署測繪處©版權所有,未經許可,不得複製。
- · 查方建議買方到該發展地盤作實地考察,以獲取對該發展地盤以及周圍 地區的公共設施及環境較佳的了解。
- 由於發展項目的邊界不規則的技術原因,鳥瞰照片可能顯示多於《一手 住宅物業銷售條例》所要求顯示的範圍。



Location of the Development 發展項目的位置

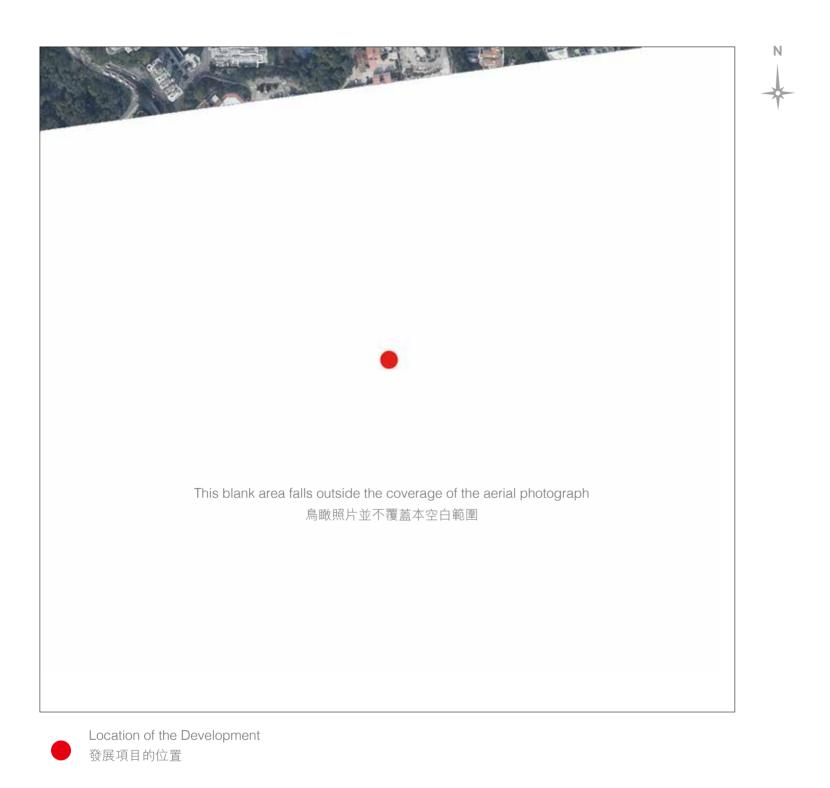
Extract from the aerial photograph taken by the Survey and Mapping Office of the Lands Department at a flying height of 6,000 feet, photo No.E212810C, dated 22nd November 2023.

摘錄自地政總署測繪處於2023年11月22日在6,000呎飛行高度拍攝之鳥瞰 照片,編號為E212810C。

Notes :

- 1. The Aerial Photograph is provided by the CSDI Portal and intellectual property rights are owned by the Government of the HKSAR.
- 2. Survey and Mapping Office, Lands Department, The Government of HKSAR © copyright reserved reproduction by permission only.
- 3. The Vendor advises prospective purchasers to conduct an on-site visit for a better understanding of the Development site, its surrounding environment and the public facilities nearby.
- 4. The aerial photograph may show more than the area required under the Residential Properties (First-hand Sales) Ordinance due to the technical reason that the boundary of the Development is irregular.

| 附註: | |
|---|------|
| 鳥瞰照片由空間數據共享平台提供,香港特別行政區政府為知識 有人。 | 產權擁 |
| 2. 香港特別行政區地政總署測繪處©版權所有,未經許可,不得複集 | IJ o |
| 查方建議買方到該發展地盤作實地考察,以獲取對該發展地盤以 地區的公共設施及環境較佳的了解。 | 及周圍 |
| 由於發展項目的邊界不規則的技術原因,鳥瞰照片可能顯示多於 住宅物業銷售條例》所要求顯示的範圍。 | 《一手 |



Extract from the aerial photograph taken by the Survey and Mapping Office of the Lands Department at a flying height of 6,000 feet, photo No.E219051C, dated 8th March 2024.

摘錄自地政總署測繪處於2024年3月8日在6,000呎飛行高度拍攝之鳥瞰照 片,編號為E219051C。

Notes :

- 1. The Aerial Photograph is provided by the CSDI Portal and intellectual property rights are owned by the Government of the HKSAR.
- 2. Survey and Mapping Office, Lands Department, The Government of HKSAR © copyright reserved reproduction by permission only.
- 3. The Vendor advises prospective purchasers to conduct an on-site visit for a better understanding of the Development site, its surrounding environment and the public facilities nearby.
- 4. The aerial photograph may show more than the area required under the Residential Properties (First-hand Sales) Ordinance due to the technical reason that the boundary of the Development is irregular.

附註:

- 鳥瞰照片由空間數據共享平台提供,香港特別行政區政府為知識產權擁 有人。
- 2. 香港特別行政區地政總署測繪處O版權所有,未經許可,不得複製。
- 由於發展項目的邊界不規則的技術原因,鳥瞰照片可能顯示多於《一手 住宅物業銷售條例》所要求顯示的範圍。